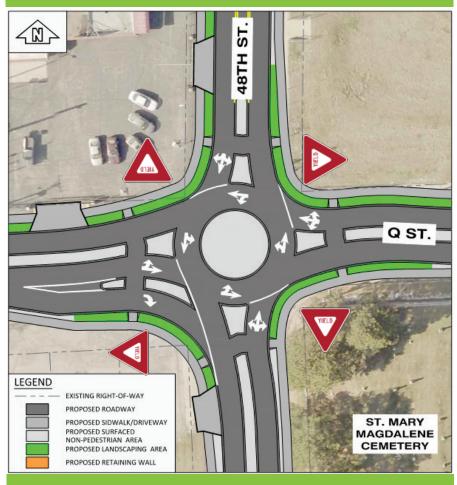


48th St. & Q St. Signalized Intersection



48th St. & Q St. Roundabout

Project Alternatives Analysis An analysis was completed for each cross-section as shown on page four of this hand-out. Additionally, the analysis includes each intersection control option as shown on this page. The analysis is a relative comparison between the alternatives for the criteria identified in the chart. The result is a qualitative assessment of the alternatives based on the criteria presented.

	Cross-	Intersection Control Evaluation					
	No-Build	2-Lane	3-Lane	48th & Y		48th & Q	
				RA	SC	RA	Signal
Pavement Rehabilitation	\bigcirc			NA	NA	NA	NA
Vehicle Safety	\bigcirc						
Pedestrian Safety	\bigcirc						
Vehicle Capacity	\bigcirc						
Minimize Right-Of-Way Impacts			\bigcirc	\bigcirc		\bigcirc	
Project Cost			\bigcirc	\bigcirc		\bigcirc	
Traffic Calming	NA	NA	NA		\bigcirc		
Driver Expectancy	NA	NA	NA				
Access Management	\bigcirc	\bigcirc		NA	NA	NA	NA
Public/Stakeholder Input	To Be Determined						
RA = Roundabout SC = One-Way Stop Control Signal = Signalized NA = Not Applicable							
BEST GOOD FAIR							

Contact Us

There will be several opportunities to provide input or ask questions of the project team.



Paula Pogge, EIT Project Manager, Public Works Division, Lity of Omaha none: 402-444-5220 mail: paula.pogge@cityofomaha.org

You can stay informed about the project by signing up for notifications at:

www.KeepOmahaMoving.com

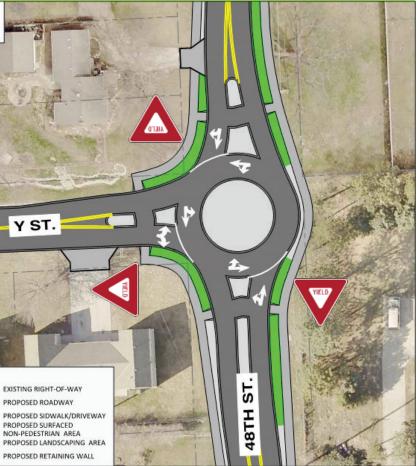
LEGEND

 $\langle N \rangle$

LEGEND

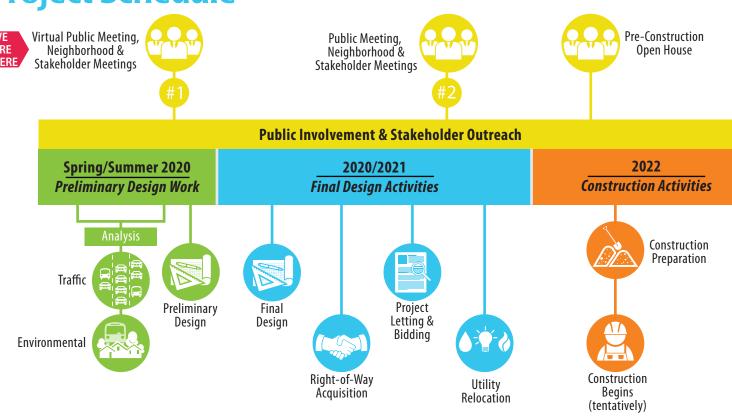


48th St. & Y St. Traditional Intersection

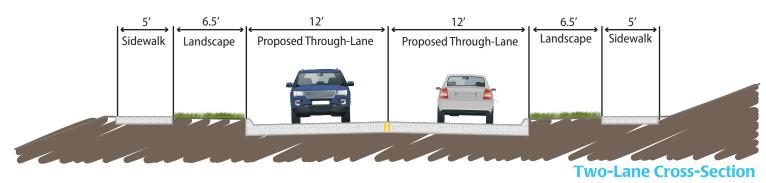


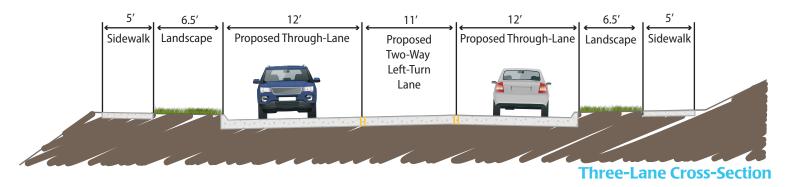
48th St. & Y St. Mini-Roundabout

Project Schedule



Typical Roadway Cross-Sections





Omaha, NE 68183





KEEP OMAHA TRANSPORTATION IMPROVEMENTS

48thStreet Improvement Project City of Omaha Project 52875 Omaha, NE

Virtual Public Information Meeting | June 23rd to July 23, 2020

Welcome!

The City of Omaha is hosting a virtual public information meeting to discuss the 48th Street Improvement Project. This online platform provides access to project related information at any time of the day. This project includes reconstruction of 48th Street between Harrison Street and 'O' Street and on 'O' Street between 48th Street and 44th Street. Project improvements include new pavement, sidewalks, and storm sewers.

Project information, documents, and a pre-recorded presentation will be available by clicking on the "48th Street Improvement Project" link on the Keep Omaha Moving website:

www.keepomahamoving.com/index.php/projects

The website also provides the option to submit project comments to the project team, which includes a web map allowing participants to tie their comments to specific locations in the study area.

Meeting Purpose

Improve Safety, Operations & Mobility

Schedule current as of June 2020, subject to change

Enhance Pedestrian Facilities

Improve Access Management



Current Daily Traffic

vehicle

9,400

Replace Aging Pavement

